CITY OF BURNABY

BYLAW NO. 14169

A BYLAW to amend Bylaw No. 4742, being Burnaby Zoning Bylaw 1965, as amended by Bylaw Nos. 5744 and 13787 being Burnaby Zoning Bylaw 1965, Amendment Bylaw Nos. 34, 1970 and 30, 2017

WHEREAS application for rezoning has been made to the Council;

AND WHEREAS the Council has held a public hearing thereon after duly giving notice of the time and place of such hearing as prescribed by Sections 466 and 467 of the *Local Government Act*, R.S.B.C. 1996;

NOW THEREFORE the Council of the City of Burnaby ENACTS as follows:

1. This Bylaw may be cited as **BURNABY ZONING BYLAW 1965**, **AMENDMENT BYLAW NO. 11, 2020.**

2. Bylaw No. 4742, as amended by Bylaw Nos. 5744 and 13787, is further amended as follows:

(a) The Map (hereinafter called "Map 'A"), attached to and forming an integral part of Bylaw No. 4742, being "Burnaby Zoning Bylaw 1965", and designated as the Official Zoning Map of the City of Burnaby, is hereby amended according to the Map (hereinafter called "Map 'B"), marginally numbered REZ. 4219, annexed to this Bylaw, and in accordance with the explanatory legend, notations, references and boundaries designated, described, delimited and specified in particularity shown upon said Map 'B'; and the various boundaries and districts shown upon said Map 'B' respectively are an amendment of and in addition to the respective districts, designated and marked on said Map 'A' insofar as the same are changed, modified or varied thereby, and the said Map 'A shall be deemed to be and is hereby declared to be amended accordingly and the said Map 'B' is hereby declared to be and shall form an integral part of said Map 'A', as if originally incorporated therein and shall be interpreted accordingly.

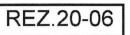
(b) The Comprehensive Development Plans, more particularly described in Bylaw Nos. 5744, and 13787 are amended as may be necessary by the development plan entitled "LTE/Future Overlay Upgrade – 7216 Mary Ave., Burnaby, BC" prepared by ROEHAMPTON WEST and on file in the office of the Director Planning and Building; and any development on the lands rezoned by this Bylaw shall be in conformity with the said Comprehensive Development Plans as amended.

Read a first time this 8th day of June, 2020 Read a second time this 6th day of July, 2020 Read a third time this 27th day of July, 2020 Reconsidered and adopted by Council this 27th day of July, 2020

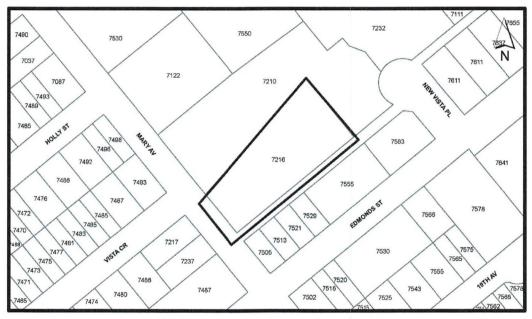
MAYOR

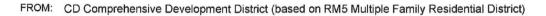
CLERK

BYLAW NUMBER 14169 BEING A BYLAW TO AMEND BYLAW NUMBER 4742 BEING BURNABY ZONING BYLAW 1965



LEGAL: Lot 94, DL 30, Group 1, NWD Plan 38962





TO: Amended CD Comprehensive Development District (based on RM5 Multiple Family Residential District and P2 Administration and Assembly District, and in accordance with the development plan entitled "LTE/Future Overlay Upgrade - 7216 Mary Ave., Burnaby, BC") prepared by Roehampton West)

PLANNING AND BUILDING DEPARTMENT	
OFFICIAL ZONING MAP	Мар "В"
	No. REZ. 4219